

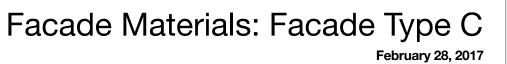
Fiber Cement Board Rain Screen System



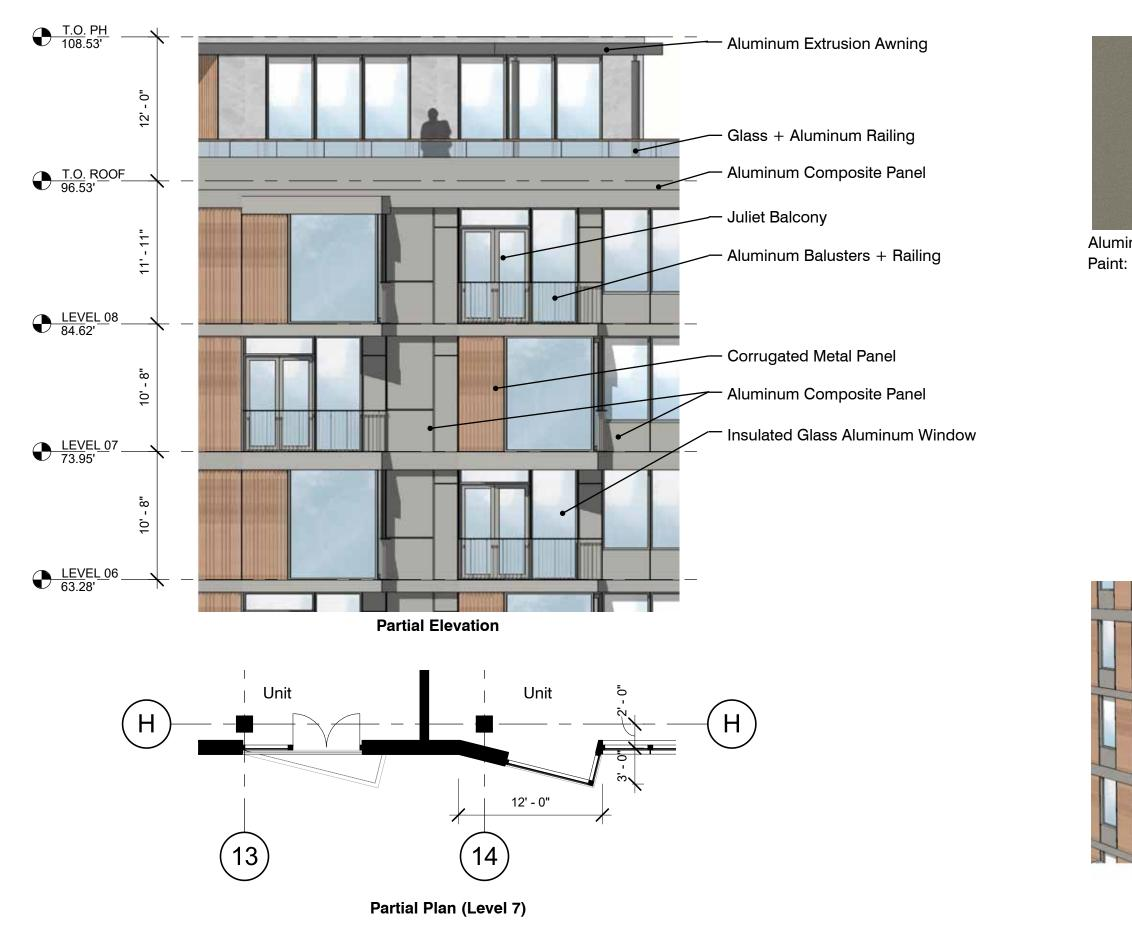
Fiber Cement Siding (Oak)



3D View









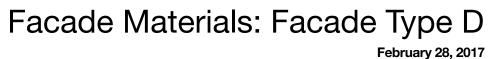
Aluminum Composite Panel Paint: Duranar XL - Summer Suede Metallic



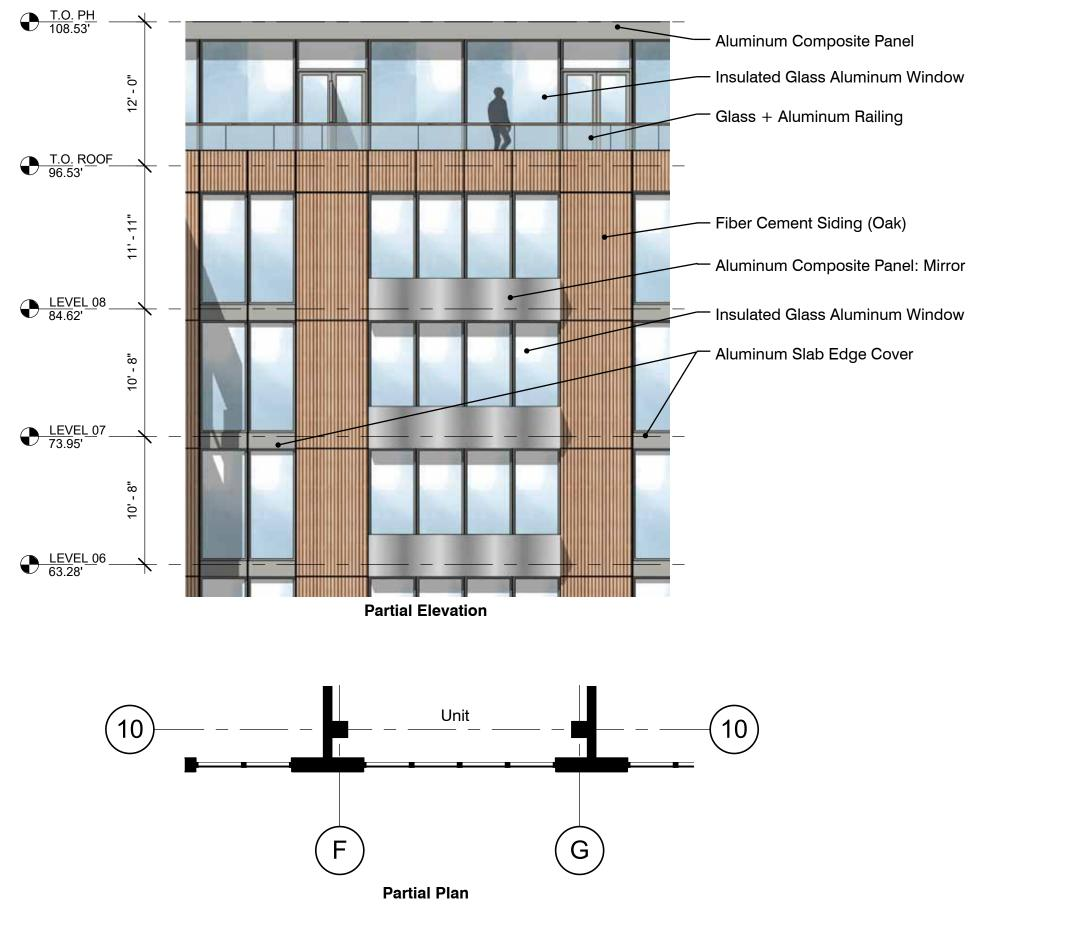
Corrugated Metal Panel



3D View









Aluminum Composite Panel Paint: Duranar XL - Summer Suede Metallic



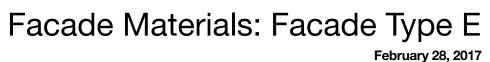
Fiber Cement Siding (Oak)



Aluminum Composite Panel Paint: Brite Mirror



3D View



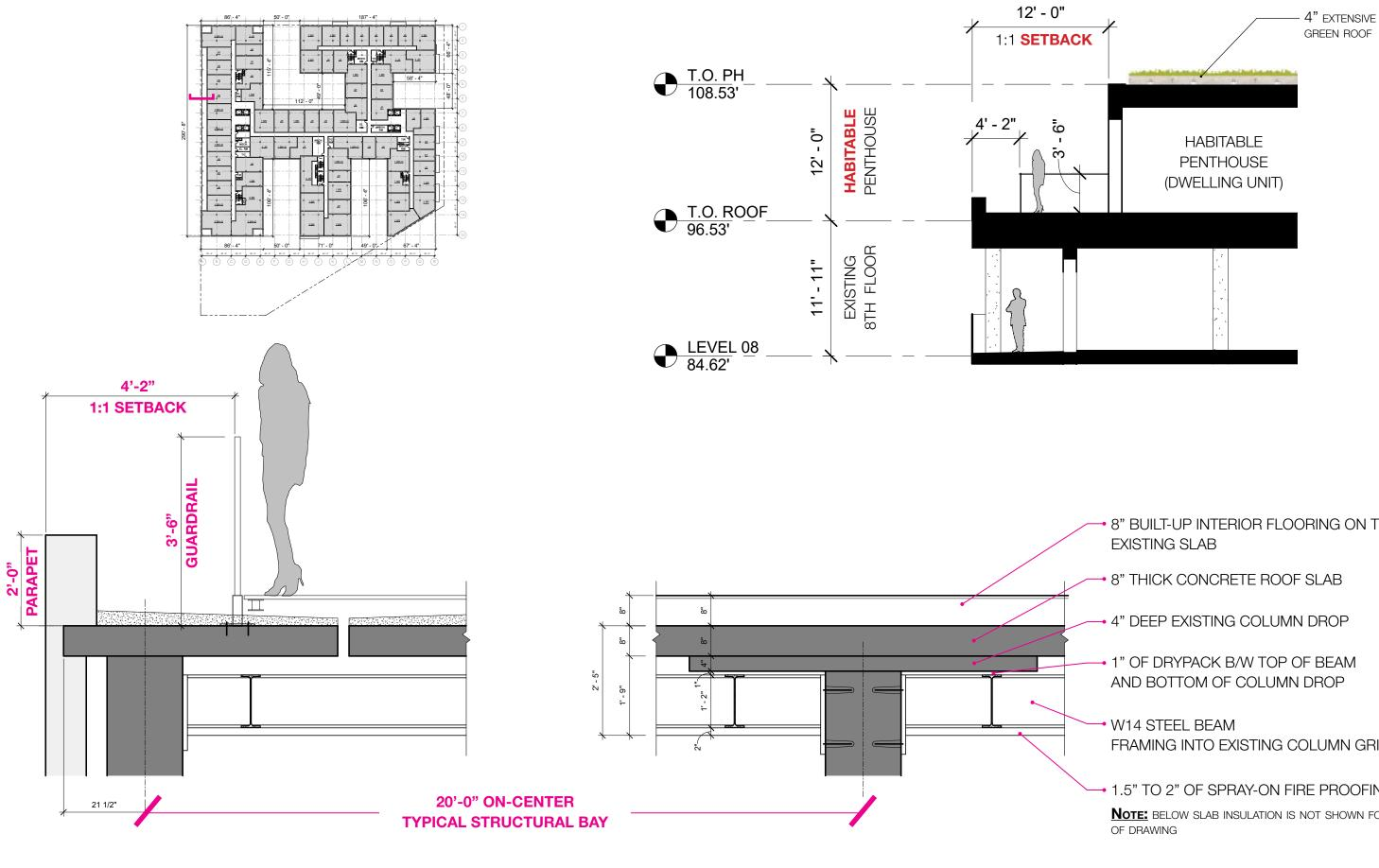








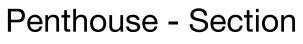




Square 613 / Lot 10

- 8" BUILT-UP INTERIOR FLOORING ON TOP OF
- 8" THICK CONCRETE ROOF SLAB
- 4" DEEP EXISTING COLUMN DROP
- 1" OF DRYPACK B/W TOP OF BEAM AND BOTTOM OF COLUMN DROP
- FRAMING INTO EXISTING COLUMN GRID
- 1.5" TO 2" OF SPRAY-ON FIRE PROOFING

NOTE: BELOW SLAB INSULATION IS NOT SHOWN FOR CLARITY













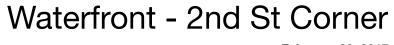
Square 613 / Lot 10

Waterfront - South Facade





Square 613 / Lot 10







Square 613 / Lot 10







Square 613 / Lot 10







Square 613 / Lot 10

Waterfront - Southeast Corner







Corner of 1st St & V St





Square 613 / Lot 10

Corner of 1st St & V St





Square 613 / Lot 10







Square 613 / Lot 10



A A55





Square 613 / Lot 10

Corner of V St & 2nd St



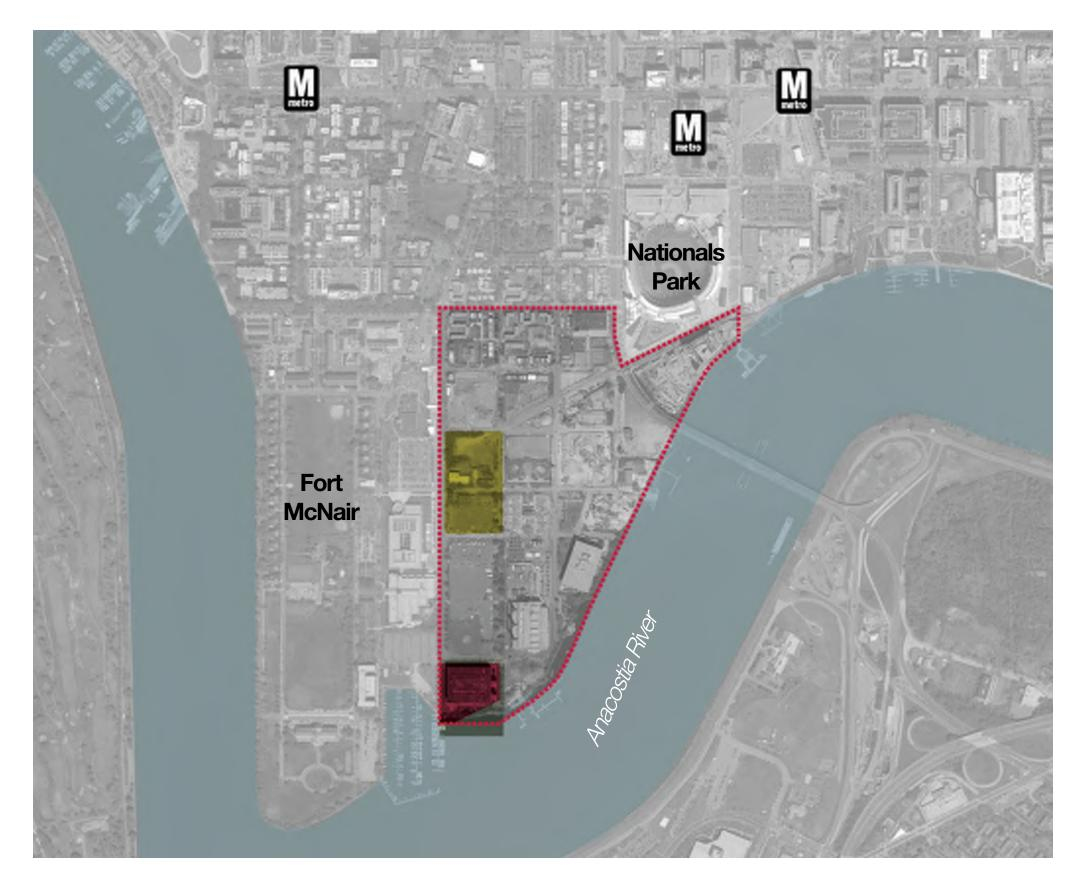
Site Analysis



Square 613 / Lot 10



Site Analysis | Buzzard Point Plan



River Point - 2100 2nd St, SW

Square 613 / Lot 10





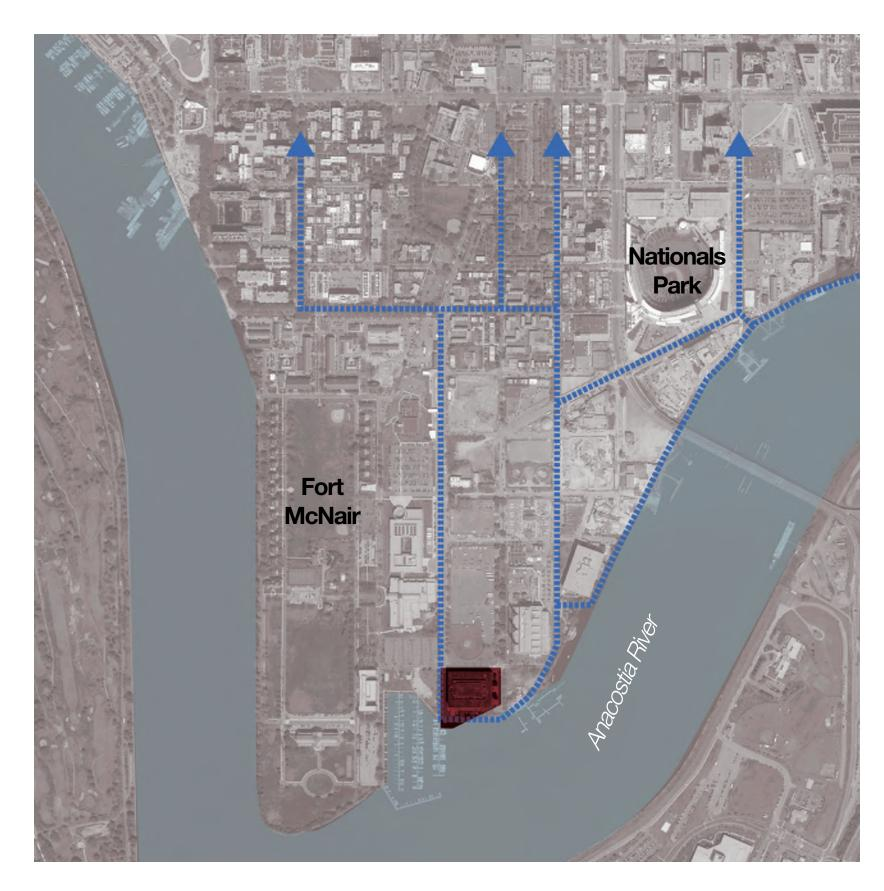
proposed DC united stadium location

site outline

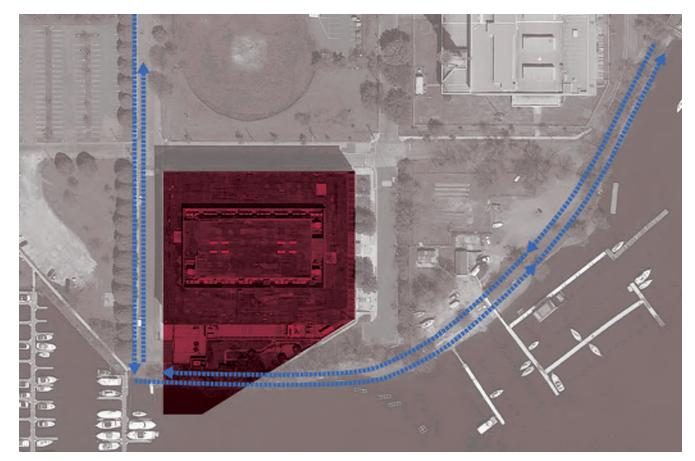
Buzzard Point study area

Metro egress






Proposed Bicycle Routes



River Point - 2100 2nd St, SW

Square 613 / Lot 10



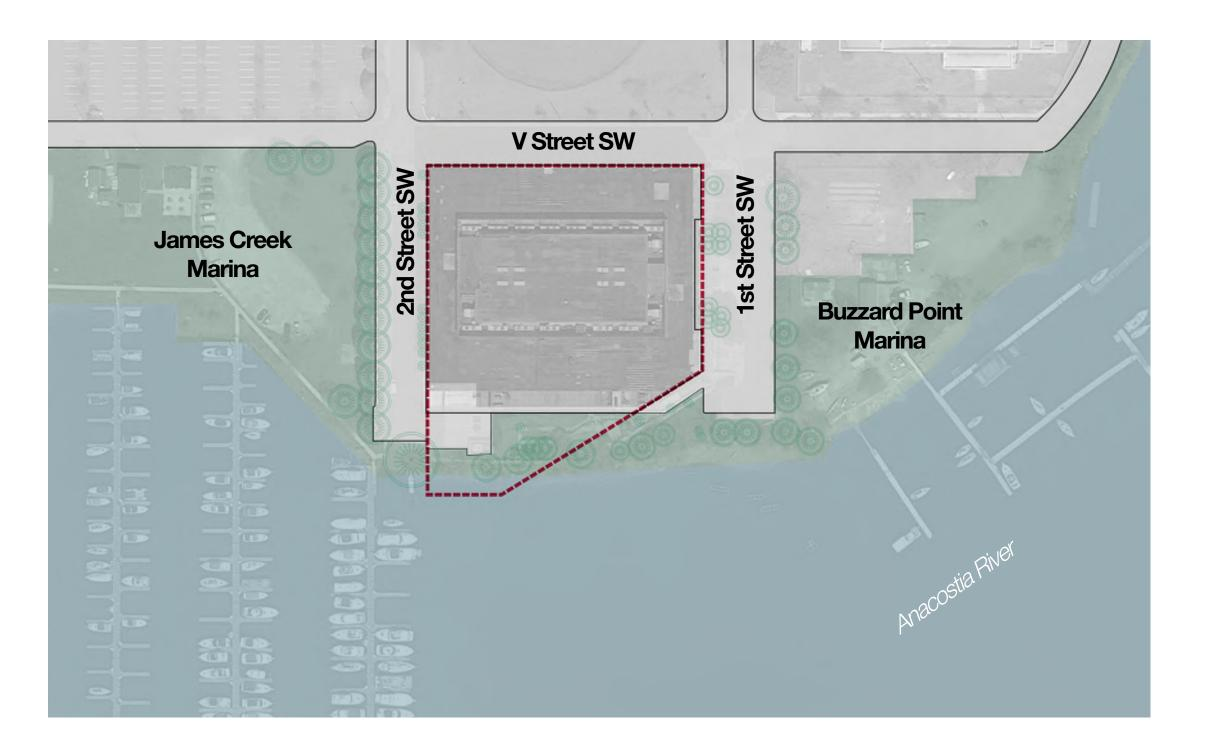


site outline

bicycle route



Site Analysis | Existing Conditions



River Point - 2100 2nd St, SW

Square 613 / Lot 10

Legend

proposed building footprint

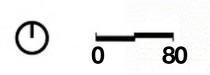
existing paved area

existing green space

property line

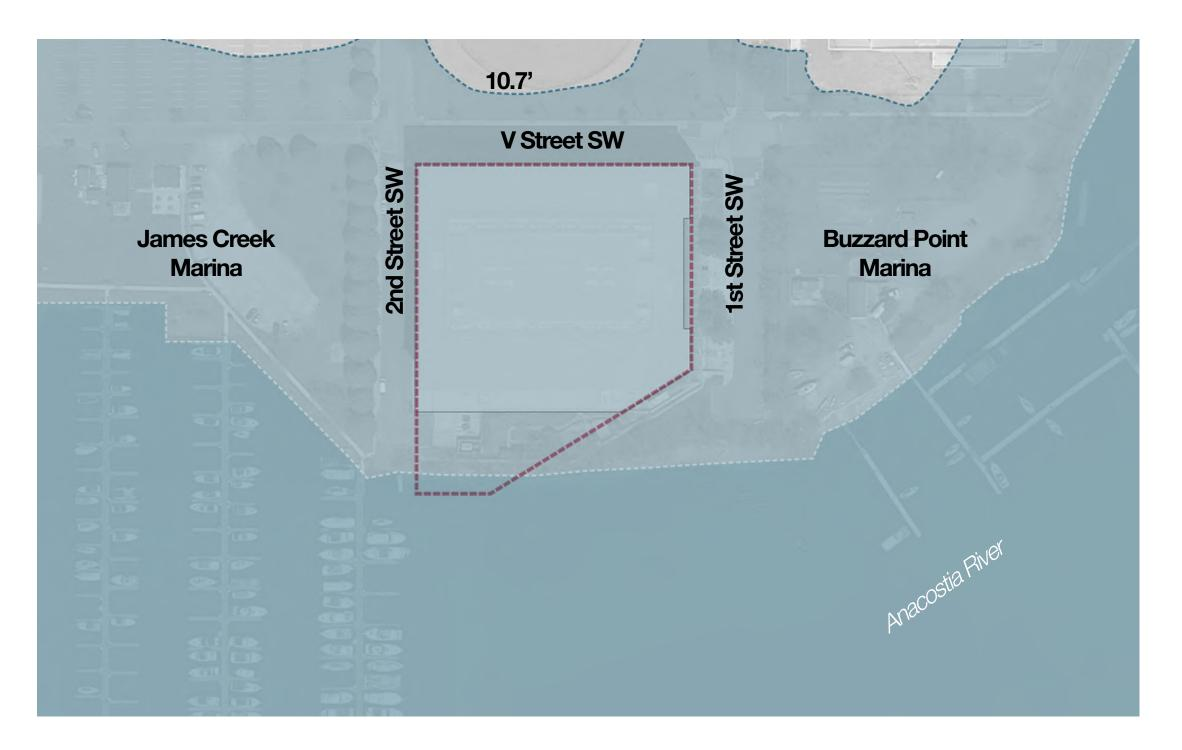


existing tree



Existing Conditions February 28, 2017

Site Analysis | 100-Year Floodplain Note: All elevations in DCVD



River Point - 2100 2nd St, SW

Square 613 / Lot 10

Legend



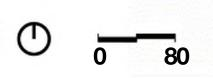
proposed building footprint

property line

existing shoreline



100-year floodplain +10.7' (DCVD)



100-Year Floodplain west 8 L5 February 28, 2017

Site Analysis | 100 Year Floodplain Note: All elevations in DCVD



River Point - 2100 2nd St, SW

Square 613 / Lot 10





site outline



100-year floodplain +10.7' (DCVD)













Square 613 / Lot 10

Legend

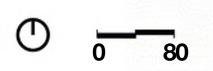
proposed building footprint

property line

existing tree - to be relocated

existing tree - to be removed

existing tree - outside R.O.W.





Site Analysis | Proposed Entry/Access



River Point - 2100 2nd St, SW

Square 613 / Lot 10

Legend



proposed building footprint



property line



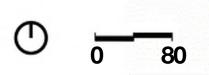
pedestrian entrance



truck loading



vehicular entrance





Utilities (existing)





electricity



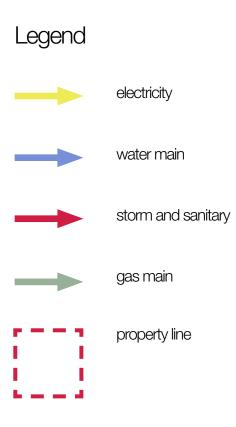
separated storm and sanitary system





River Point - 2100 2nd St, SW

Square 613 / Lot 10







Square 613 / Lot 10

Legend



proposed building footprint



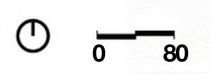
property line

Note:

HP: 10.10' DCVD

LP: 0' DCVD (per survey)

existing FFE: 9.95'





River Point Vision



Square 613 / Lot 10



Plan Rendering

Note: Area outside property line requires coordination with neighboring property owner



River Point - 2100 2nd St, SW

Square 613 / Lot 10

3D Renderings west a



Bird's Eye View Note: Area outside property line requires coordination with neighboring property owner



River Point - 2100 2nd St, SW

Square 613 / Lot 10

3D Renderings west a



Waterfront Shelldeck

Note: Area outside property line requires coordination with neighboring property owner



River Point - 2100 2nd St, SW

Square 613 / Lot 10

3D Renderings west 8 L14



Square 613 / Lot 10

3D Renderings west a



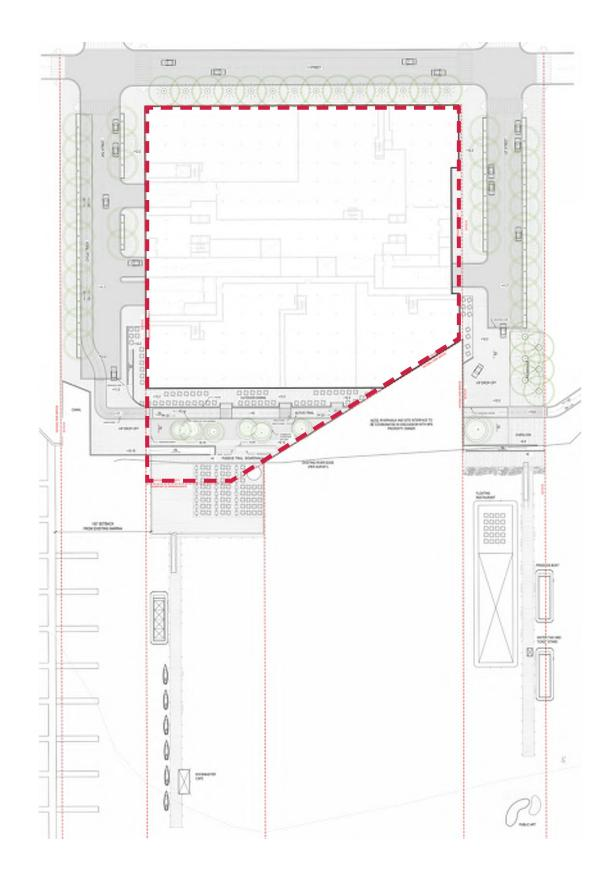
Proposed Phase I



Square 613 / Lot 10



Site Plan: Full Buildout

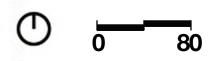


River Point - 2100 2nd St, SW

Square 613 / Lot 10

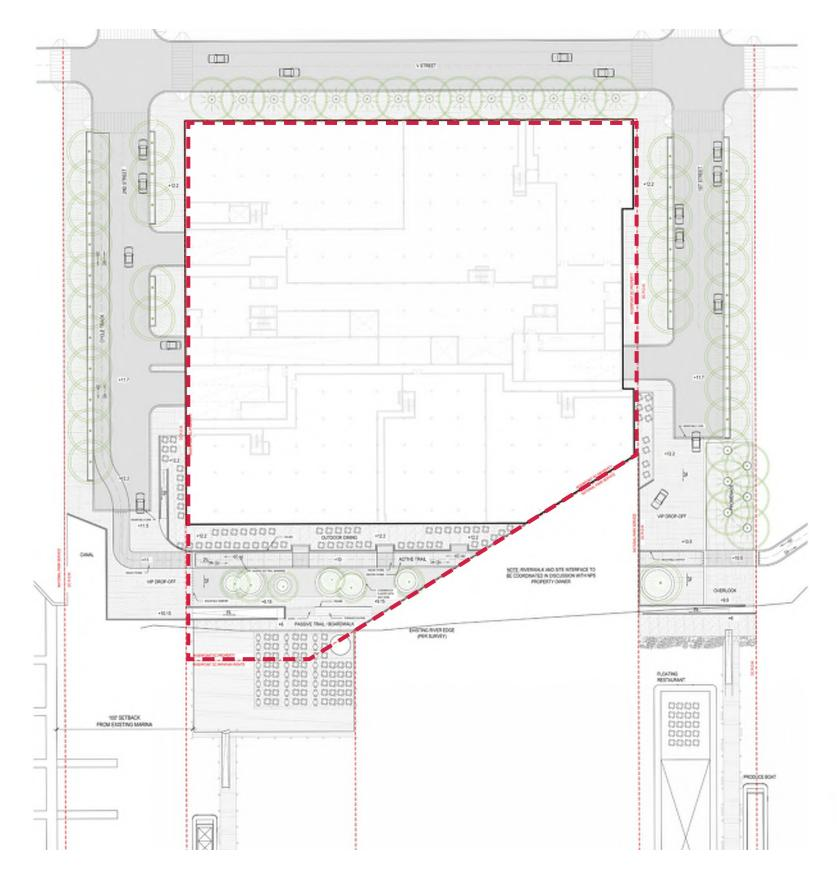


property line



Site Plan: Full Buildout westa L17 February 28, 2017

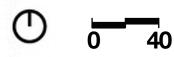
Site Plan: Full Buildout



River Point - 2100 2nd St, SW

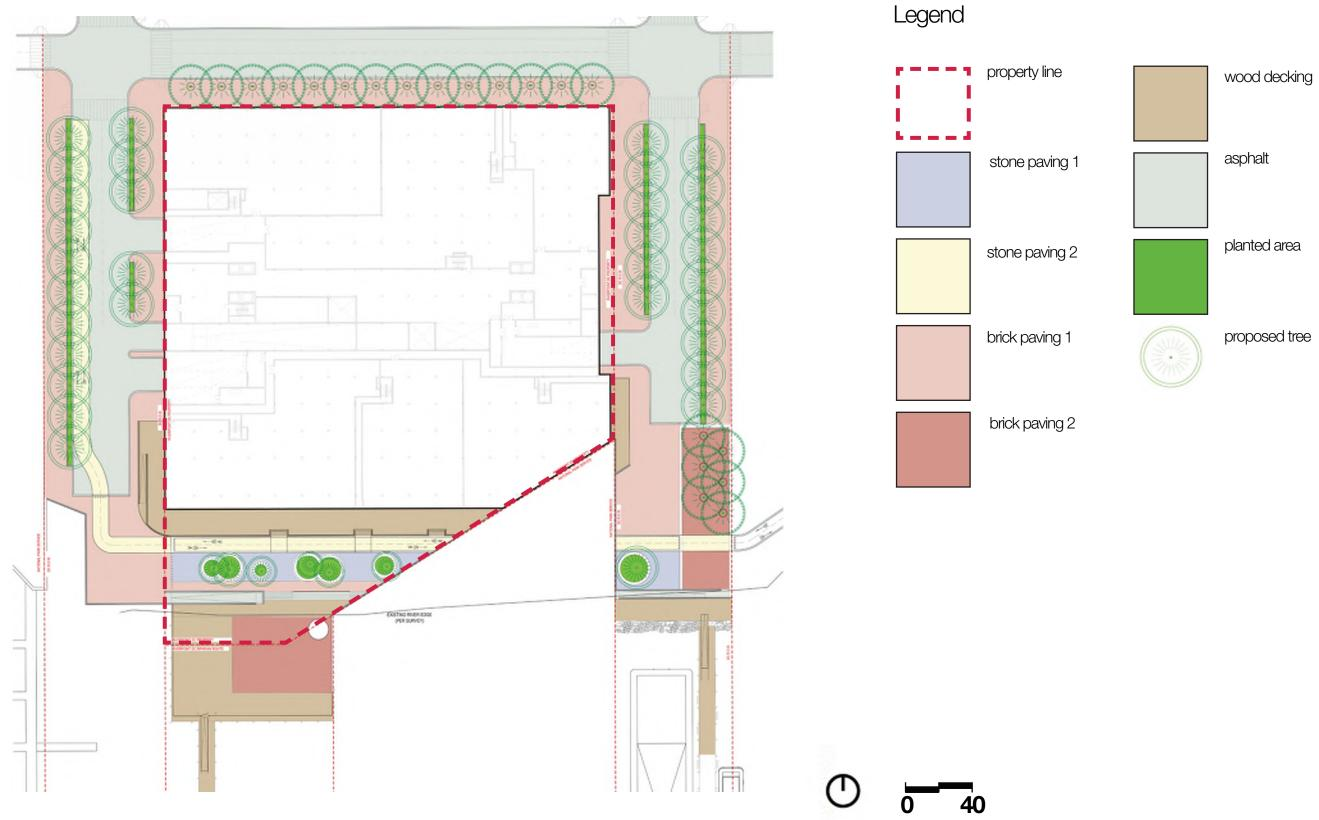


property line

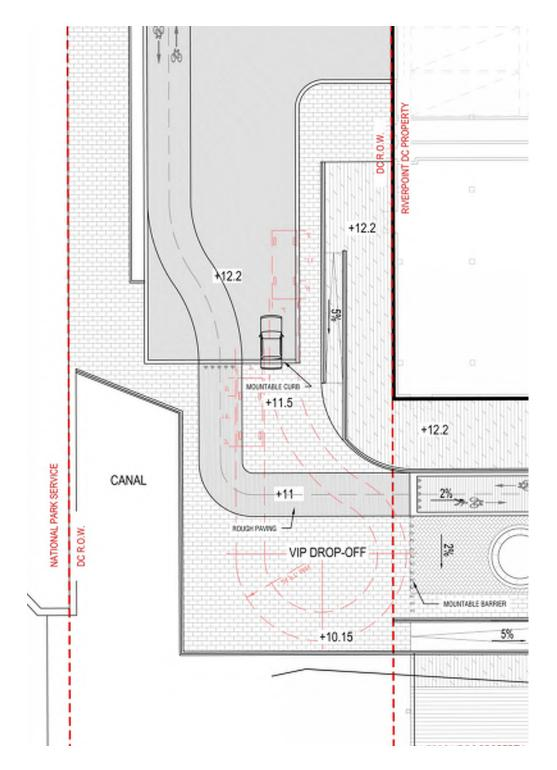


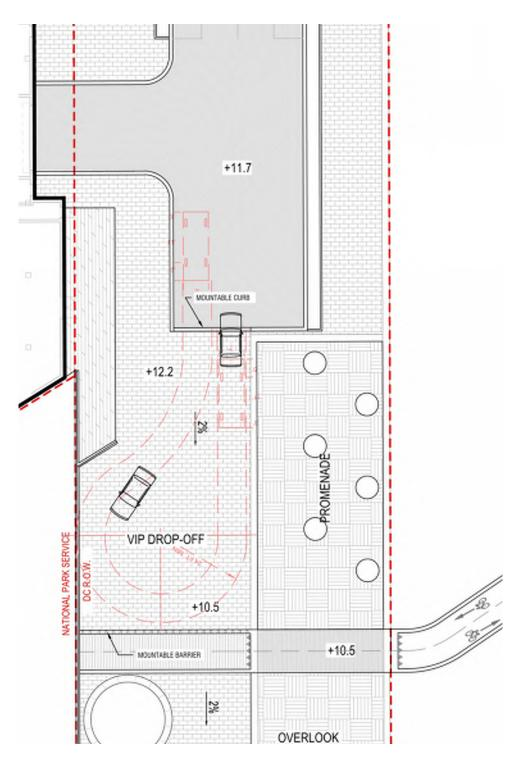
Site Plan: Full Buildout westa





Site Plan: Paving and Planting **WESTB** L19





2nd Street



River Point - 2100 2nd St, SW

Square 613 / Lot 10



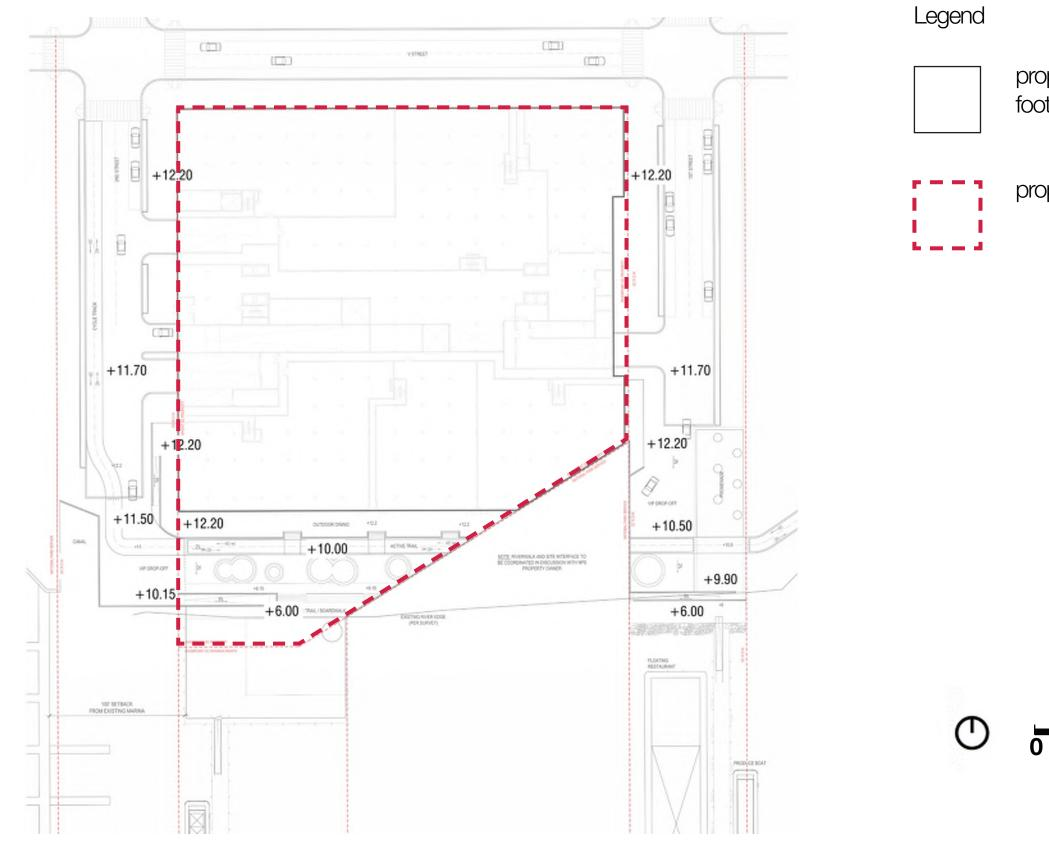
mountable curb



mountable barriers



Site Plan: Grading



River Point - 2100 2nd St, SW

Square 613 / Lot 10

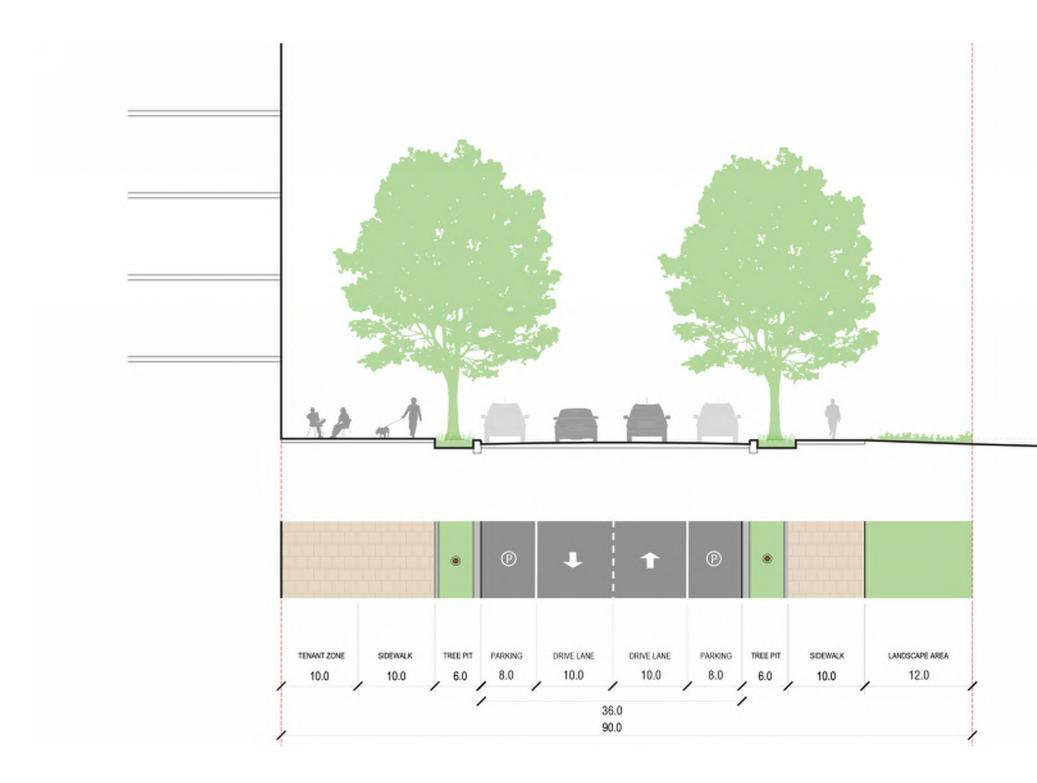
proposed building footprint

property line



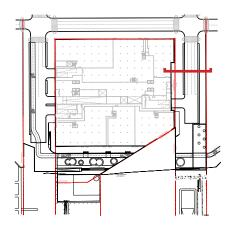


Site Sections




River Point - 2100 2nd St, SW

Square 613 / Lot 10

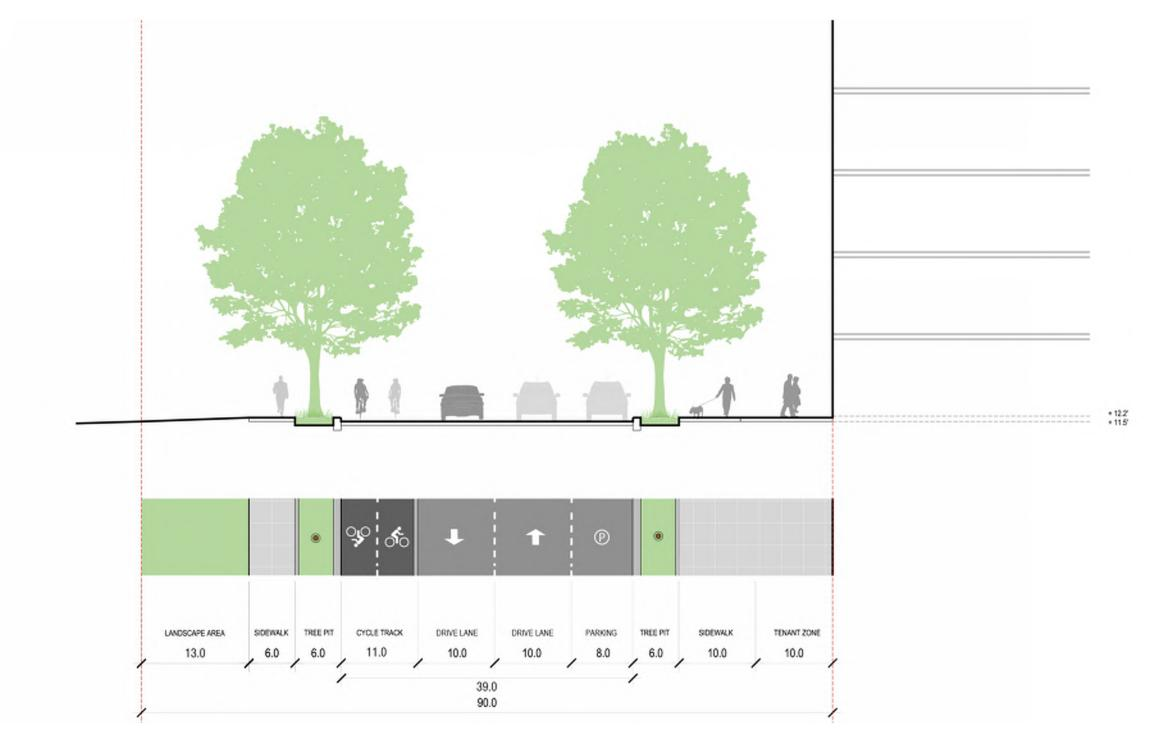


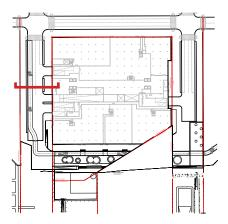






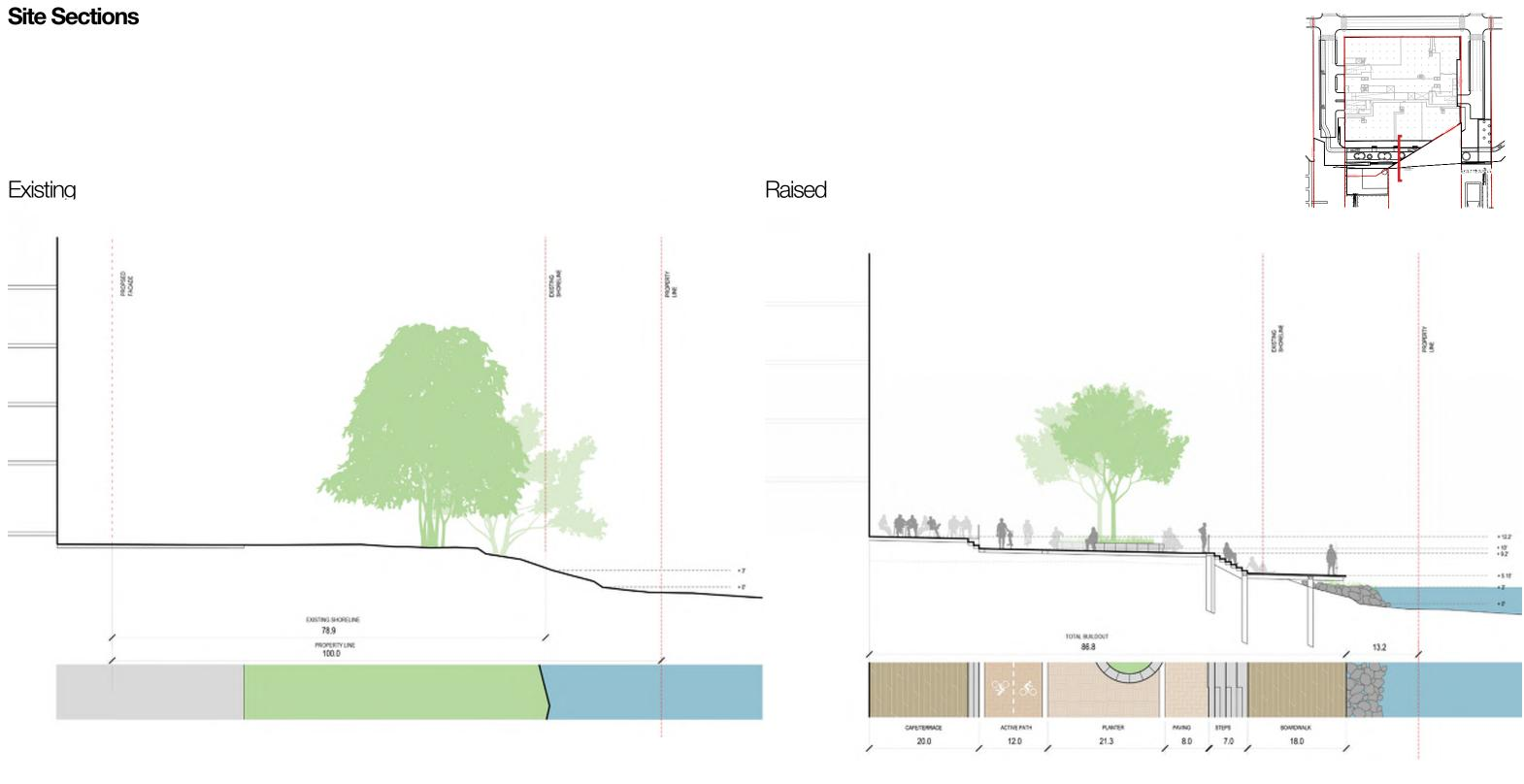












0 10

River Point - 2100 2nd St, SW

Square 613 / Lot 10



